

Table of Contents

O General 0-01 Cover Page 0-02 Table of Contents 1 Context & Development Data 1-01 Context and Aerial Photo View from North

1-01	Context and Aerial Photo View from N
1-02	Overall PUD Site Area
1-03	Illustrative Site Plan
1-04	Building Height, Area & Use Diagram
1-05	Capitol Crossing Aerial Photo
1-06	Capitol Crossing Context Images
1-07	Capitol Crossing Context Images
1-08	Site Plan
1-09	Development Data and Zoning
1-10	Center Block Program Areas
1-11	Aerial of Center Block and Context
1-12	Overall PUD Site Plan
1-13	PUD Circulation Plan
1-14	Center Block Site Plan
1-15	Detailed Site Plan
1-16	Court Diagrams
1-17	LEED Scorecard for CCIII (Residentia
1-18	LEED Scorecard for CCIV (Hotel)

2 Images and Overall Elevations

2-01	Aerial
2-02	Image 1- Overall from Residential
2-03	Image 2- Residential
2-04	Image 3- Overall from Hotel
2-05	Image 4- Hotel Southeast Corner
2-06	Image 5- Hotel Southwest Corner
2-07	Image 6- North from Pedestrian Way
2-08	Image 7- 2nd & F St Looking North
2-09	Image 8- Hotel South Elevation Close-up
2-10	Image 9- Residential Nth Elevation Close-up

3 CCIII & CCIV- Plans

3-01	Podium Plan L1- Ground Floor
3-02	Podium Plan- Second Floor
3-03	Overall Plan L3- Third Floor
3-04	Overall Plans- Fourth- Sixth Floors
3-05	Overall Plan- Seventh Floor
3-06	Overall Plans- Eighth-Tenth Floors
3-07	Overall Plan- Eleventh Floor
3-08	Overall Plan- Twelfth Floor
3-09	Overall Plan- Roof Plan
3-10	Overall Plan-Penthouse Floor Plan

4 CCIII & CCIV Overall Elevations

4-01	Overall Projected North Elevation
4-02	Overall Projected East Elevation
4-03	Overall Projected South Elevation
4-04	Overall Projected West Elevation
4-05	Residential and Podium South Elevation
4-06	Hotel Projected North Elevation

5 CCIII & CCIV Wall Systems

5-01	Exterior Details- Podium North Lobby
5-02	Exterior Details- Podium South Lobby
5-03	Exterior Details- Podium East- 2nd Avenue (South End)
5-04	Exterior Details- Podium East- 2nd Avenue (North End)
5-05	Exterior Details- Residential - Wall Type 1
5-06	Exterior Details- Residential- Wall Type 2
5-07	Exterior Details- Residential- Wall Type 1 with Balcony
5-08	Exterior Details- Residential- Wall Type 1 with Juliet Balcony
5-09	Exterior Details- Hotel- Wall Type 1 (Typical)
5-10	Exterior Details- Hotel- Wall Type 1 (L2 &

6 CCIII & CCIV Building Materials

Podium)

6-01	Building Materials- Podium
6-02	Building Materials- Residential
6-03	Building Materials- Hotel

7 CCIII & CCIV Building Sections

7-01	Residential & Hotel North-South Section
7-02	Residential & Hotel East- West Section
7-03	Hotel East- West Section
7-04	Enlarged Section- Residential Penthouse
7-05	Enlarged Section- Hotel Roof Setback

8 CCIV & CCIV Signage

8-01	Residential & Podium North Elevation Signage
8-02	Residential & Podium South Elevation Signage
8-03	Signage Examples

9 Public Space Projections

9-01 Site Projection Extents

10 Approved Below-Grade Garage Plans

10-01	Garage level PO
10-02	Garage Level P1

11 Landscape Drawings

11-01	Overall Landscape Site Plan
11-02	Landscape Plan-Terrace Level 2
11-03	Materials & Planting- Terrace Level 2
11-04	Landscape Elevation- Terrace Level 2
11-05	Landscape View- Terrace Level 2
11-06	Landscape Plan- Terrace Level 3
11-07	Materials and Planting-Terrace Level 3
11-08	Landscape Elevation-Terrace Level 3
11-09	Landscape View-Terrace Level 3
11-10	Landscape Plan - Residential Roof
11-11	Materials and Planting- Residential Roof
11-12	Landscape Elevation- Residential Roof
11-13	Landscape View- Residential Roof
11-14	Landscape View Residential Roof
11-15	Landscape Plan- Hotel Roof
11-16	Materials and Planting- Hotel Roof
11-17	Landscape Elevation-Hotel Roof
11-18	Landscape View - Hotel Roof
11-19	Landscape View- Hotel Roof
11-20	Landscape Approved Streetscape and Trees
11-21	Landscape Approved Planter

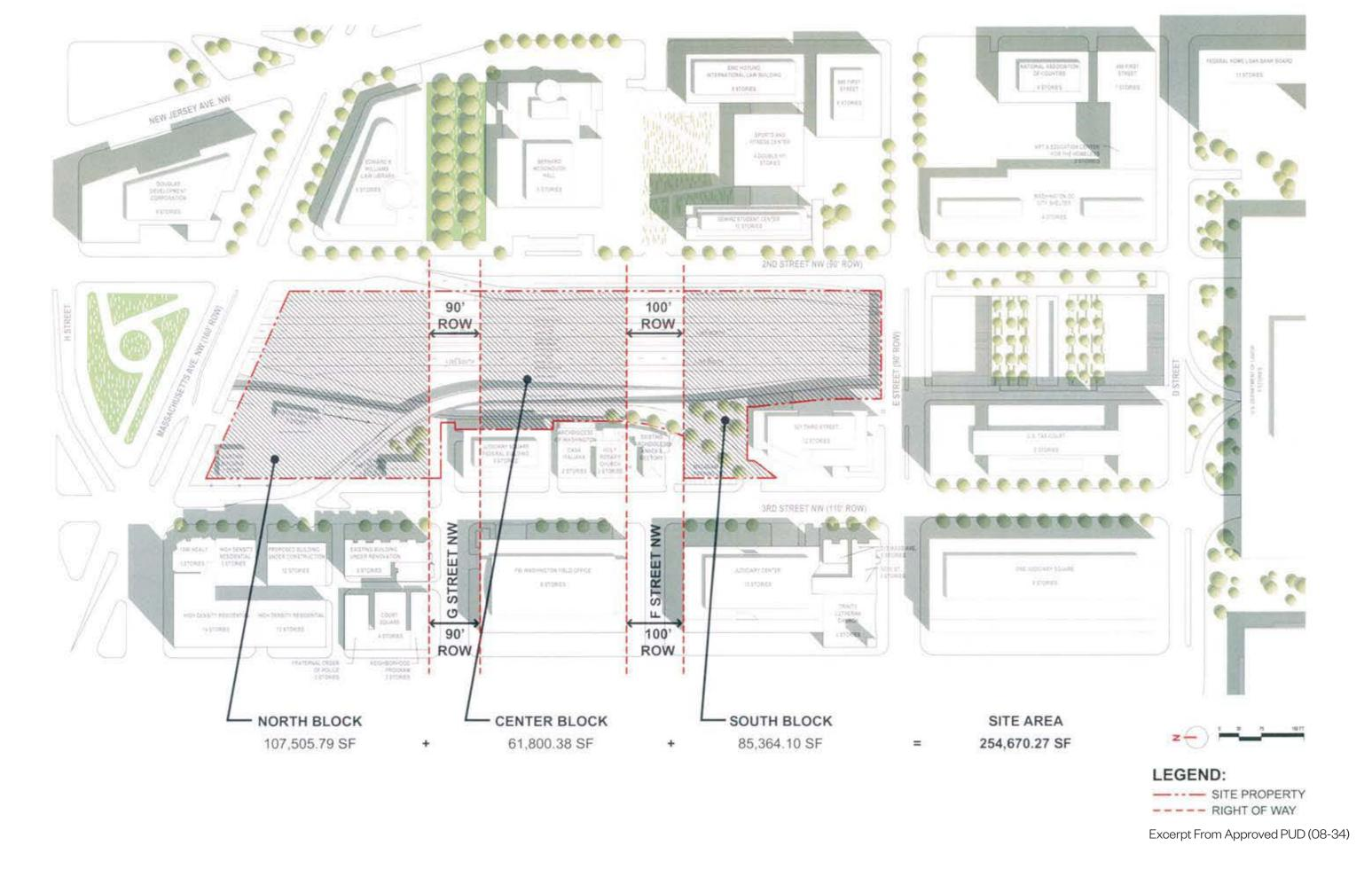
12 Civil Drawings

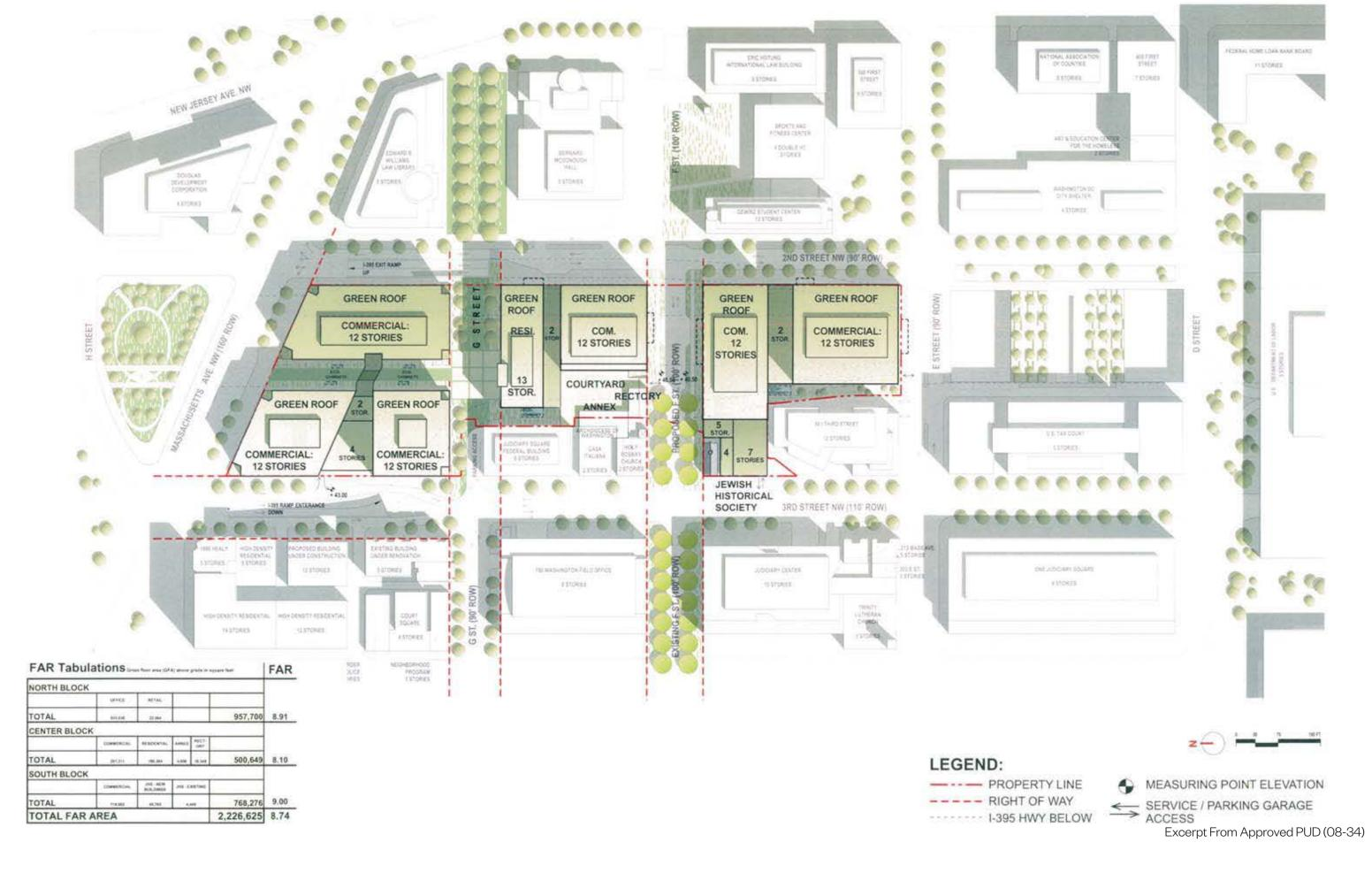
12-01	Existing Site and Utility Plan
12-02	Civil Site Layout Plan
12-03	Site Circulation Plan
12-04	Site Grading Plan
12-05	Soil Erosion and Sediment Control Details

1-0: Context & Development Data

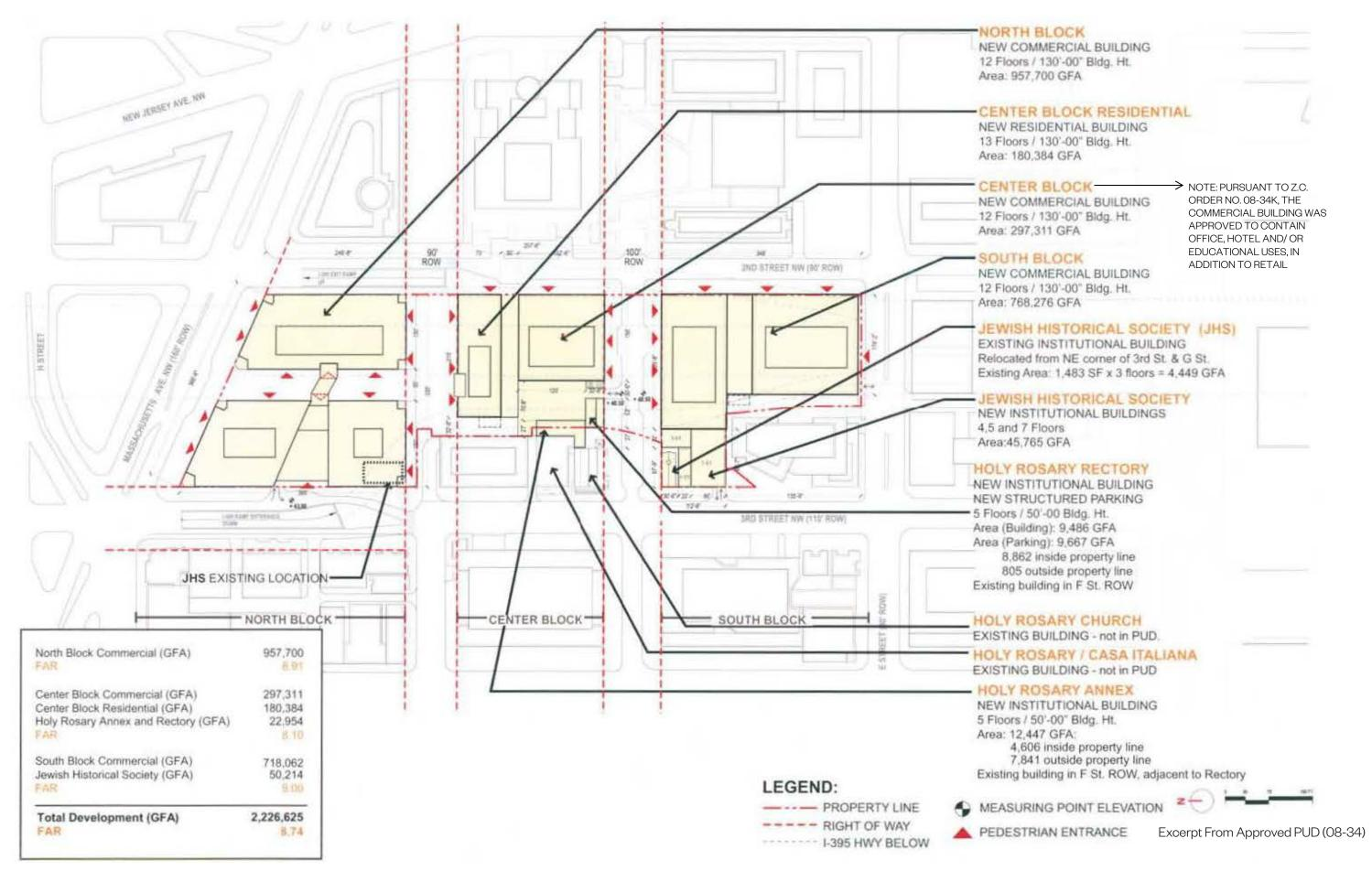


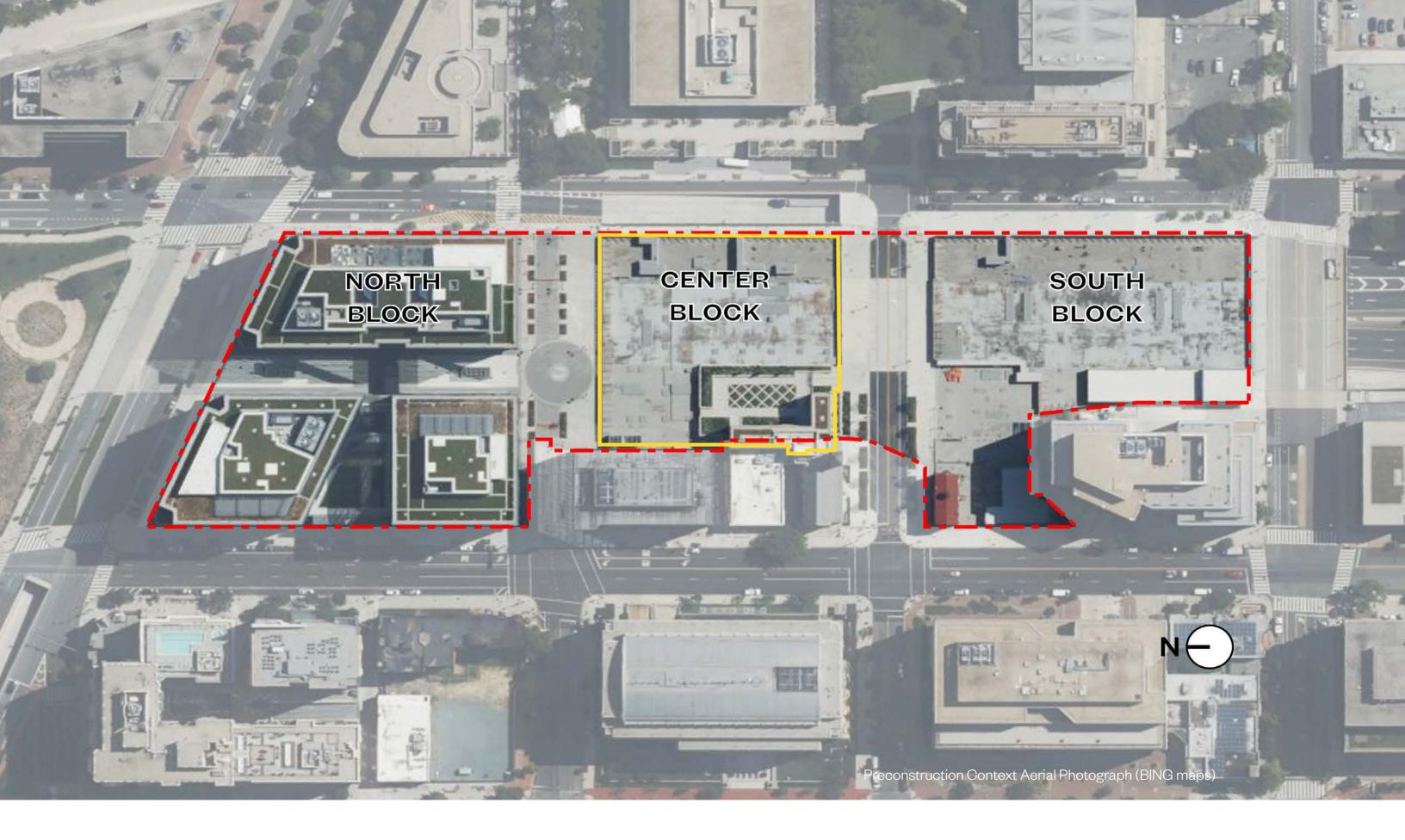
Excerpt From Approved PUD (08-34)






Illustrative Site Plan











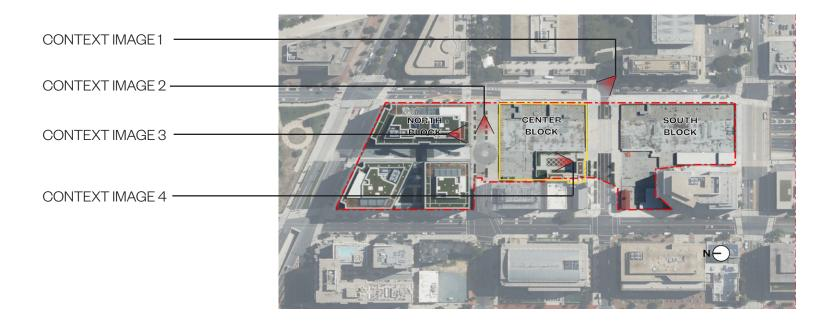
CONTEXT IMAGE 1: FROM SE CORNER OF 2ND AND F LOOKING NORTHWEST

CONTEXT IMAGE 2: FROM G STREET LOOKING WEST


CONTEXT IMAGE 3: FROM NORTH BLOCK LOOKING SOUTH



CONTEXT IMAGE 4: FROM HOLY ROSARY COURTYARD LOOKING NORTH



CONTEXT IMAGE KEY



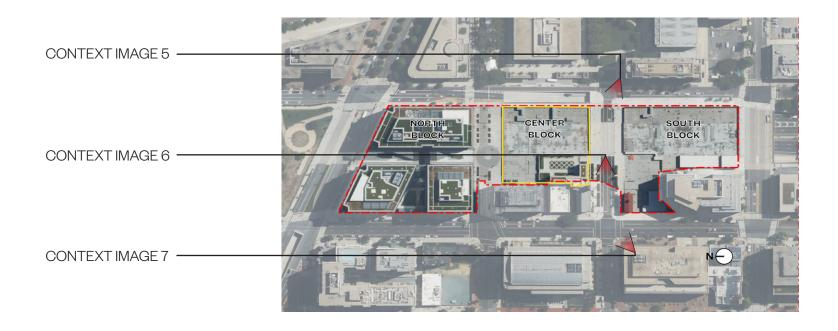


CONTEXT IMAGE 5: FROM SE CORNER OF 2ND AND FLOOKING NORTHWEST

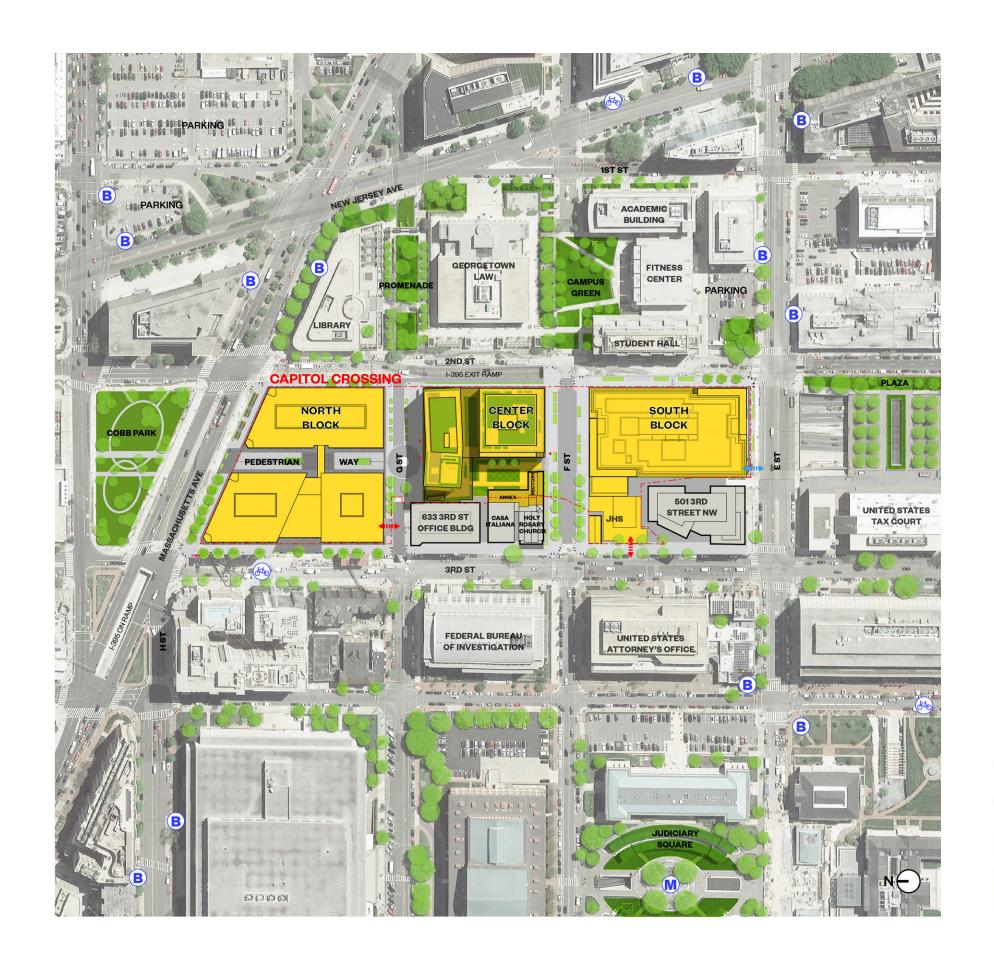
CONTEXT IMAGE 6: FROM F STREET LOOKING WEST



CONTEXT IMAGE 7: FROM SW CORNER OF 3RD AND F LOOKING NORTHEAST



CONTEXT IMAGE KEY



- CAPITOL CROSSING PARKING ENTRANCE
- CAPITOL CROSSING LOADING ENTRANCE
- METRO STOP
- **B**US STOP
- BIKESHARE STOP